# 2022 GUAN TIDE CHART CALENDAR

UNIVERSITY OF GUAM





# **GUAM SPEARFISHING**

All photos were submitted locally by fishers of Guam.



JANUARY



**FEBRUARY** 



MARCH









JUNE



JULY



AUGUST



## **SEPTEMBER**



DECEMBER

TIDE CHART DATA: The monthly tide charts are based out of Apra Harbor, Guam and were prepared by the University of Guam Marine Laboratory. Displayed data have no warranties of any type and are not meant for navigation. Tidal height is measured in feet relative to the mean lower low water tidal datum.







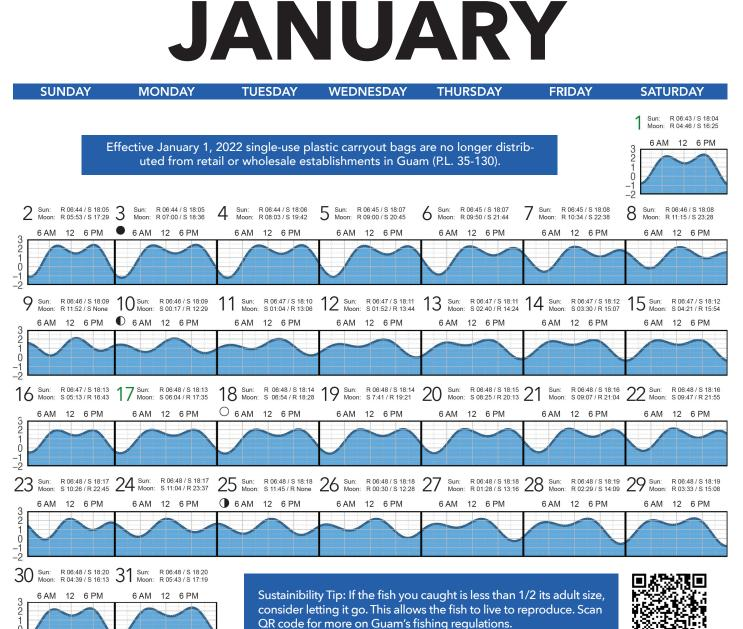
Short-nose Unicornfish (Naso Unicornis) CHamoru: Tåtaga' Caught by: Leilani Sablan

#### January Holidays

1 - New Year's Day 17 - Martin Luther King Jr. Day











Bluefin Trevally (Caranx melampygus) CHamoru: Tarakitu Caught by: Brett Taylor

#### **February Holidays**

11 - Chinese New Year

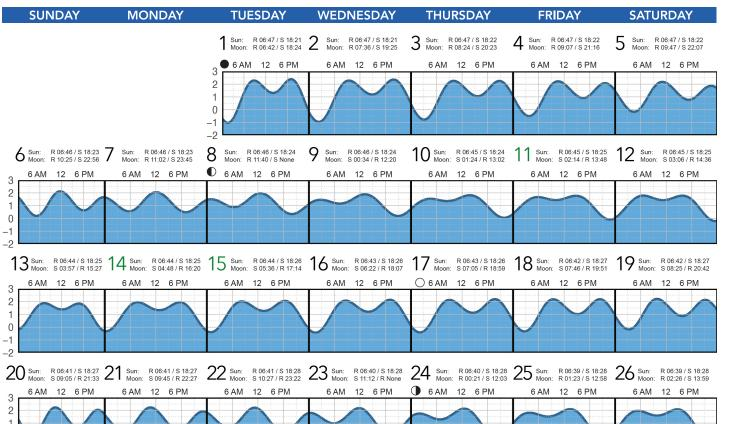
- 14 Valentine's Day
- 15 President's Day

#### NOTES





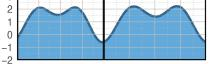
# FEBRUARY



 $27_{Moon:}^{Sun:} \underset{R \ 03:29}{\overset{R \ 06:38}{\to} 15:03} 28_{Moon:} \underset{R \ 04:29}{\overset{R \ 06:37}{\to} 15:03} 328_{Moon:} \underset{R \ 04:29}{\overset{R \ 04:29}{\to} 16:07} 318:29}$ 

0 -1 -2





Sustainibility Tip: Fish rely on our coral reefs for habitat and food. Protecting our coral reefs also means protecting Guam's food. For more info, scan here to check out the official UOG Sea Grant website.







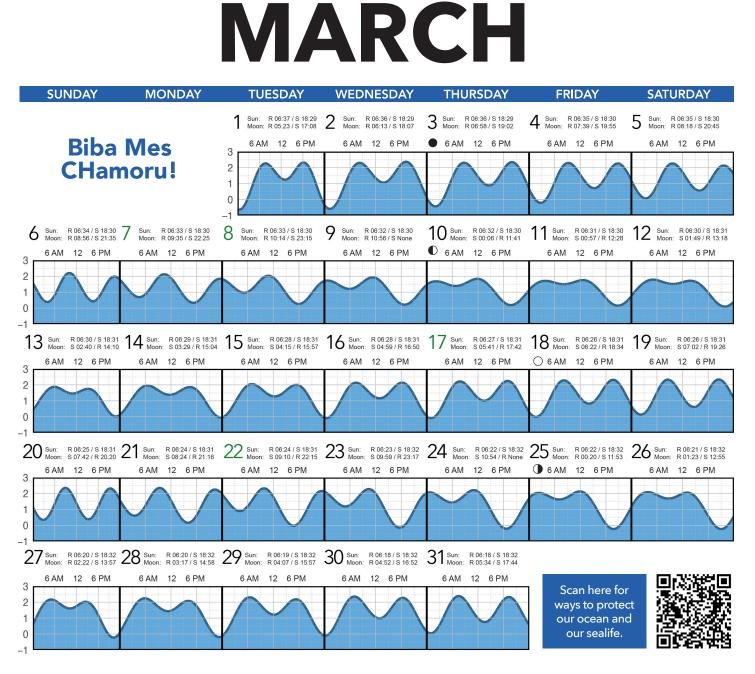
Wahoo <sub>pictured far right</sub> (Acanthocybium solandri) CHamoru: Toson

Caught by: Robert John Koss, Michael Orr, Bret Whitman and Jordon Garrison

#### **March Holidays**

- 1 Guam History and Chamorro Heritage Day
- 8 International Women's Day
- 17 St. Patrick's Day
- 22 World Water Day









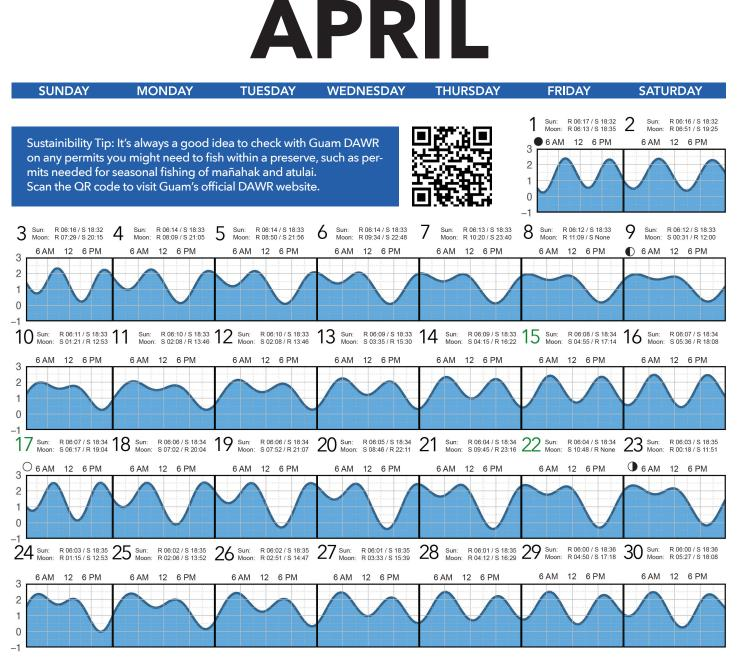
#### Octopus (Octopoda) CHamoru: Gåmson Caught by: Ron Laguana

#### **April Holidays**

15 - Good Friday 17 - Easter 22 - Earth Day











**Brassy Trevally** (Caranx papuensis) CHamoru: Tarakitu

Caught by: Casierra Cruz, Deidre Weakley and Cabrini Cruz

#### **May Holidays**

8 - Mother's Day 23 - World Turtle Day

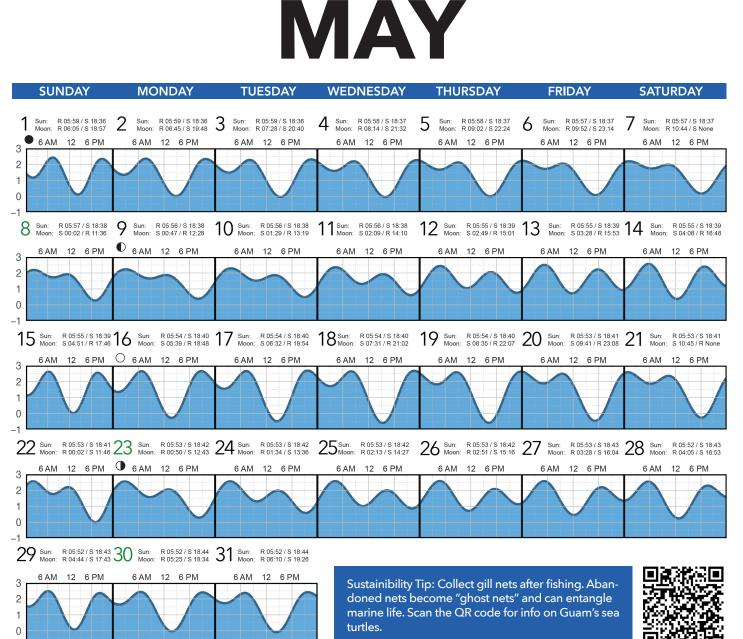
30 - Memorial Day

NOTES



\_1









Blue Marlin (Makaira nigricans) CHamoru: Båtu Caught by: Robert John Koss

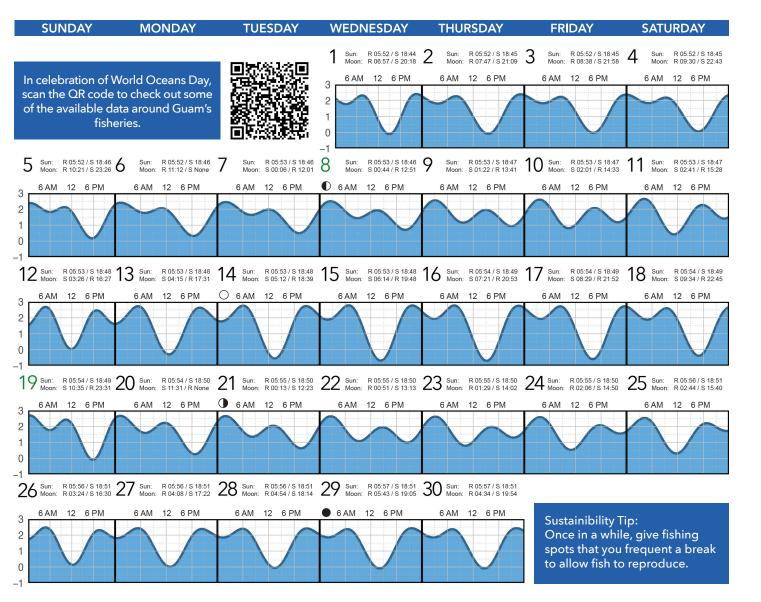
#### June Holidays

8 - World Oceans Day 19 - Father's Day

#### NOTES








JUNE









Red Grouper (Epinephelus morio) CHamoru: Gådau Caught by: Nick Osh

#### **July Holidays**

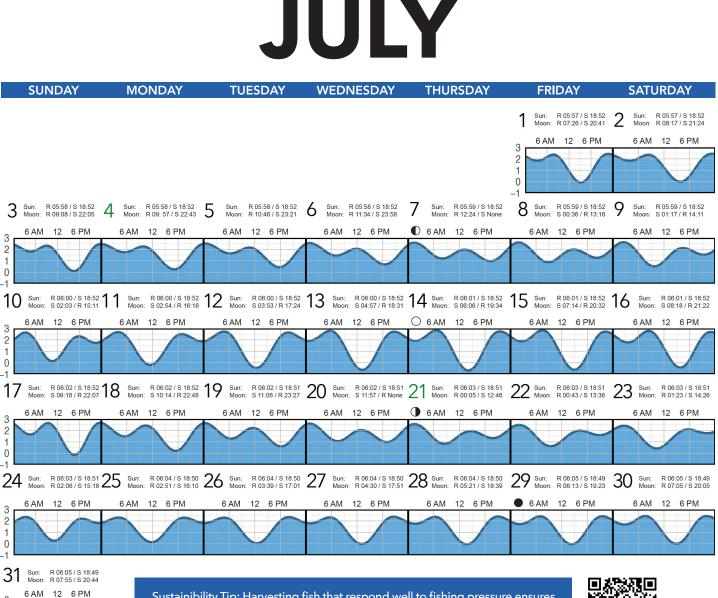
4 - Independence Day 21 - Liberation Day

#### NOTES



3





Sustainibility Tip: Harvesting fish that respond well to fishing pressure ensures that pressure is taken off of species in decline. Scan the QR code for moreon Guam's fishing regulations.







# Assorted Reef Fish

Caught by: Napu Castro, Ron Laguana Sr. and Ron Laguana II

#### August Holidays

19 - World Photo Day

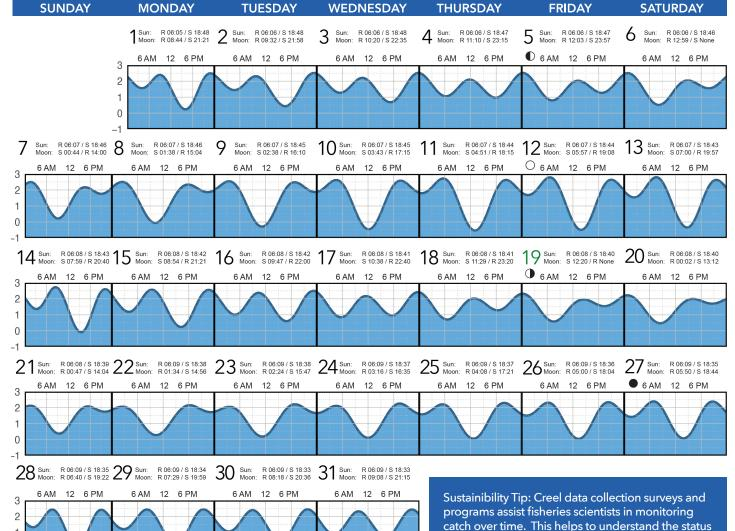
Check out UOG Sea Grant's Instragram page here!



1

0

# AUGUST



of Guam's fish population. Participate in a survey!









Sailfish (Istiophorus) CHamoru: Guihan Låyak Caught by: Robert Koss

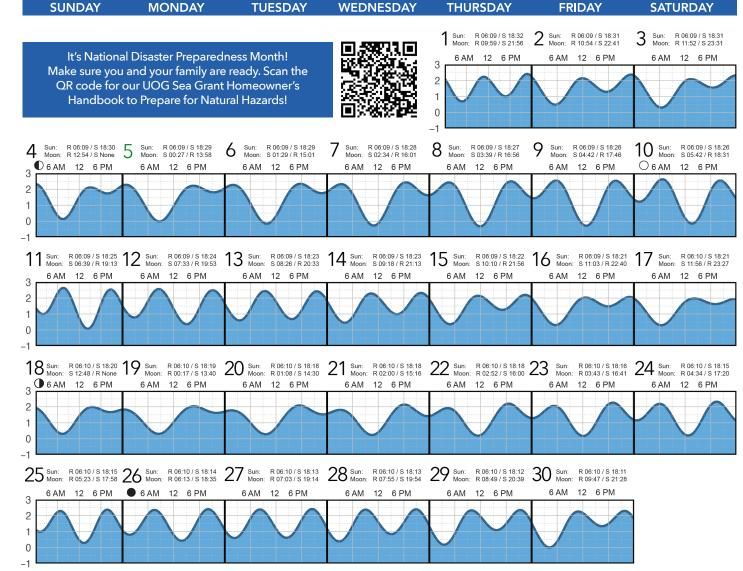
#### September Holidays

5 - Labor Day













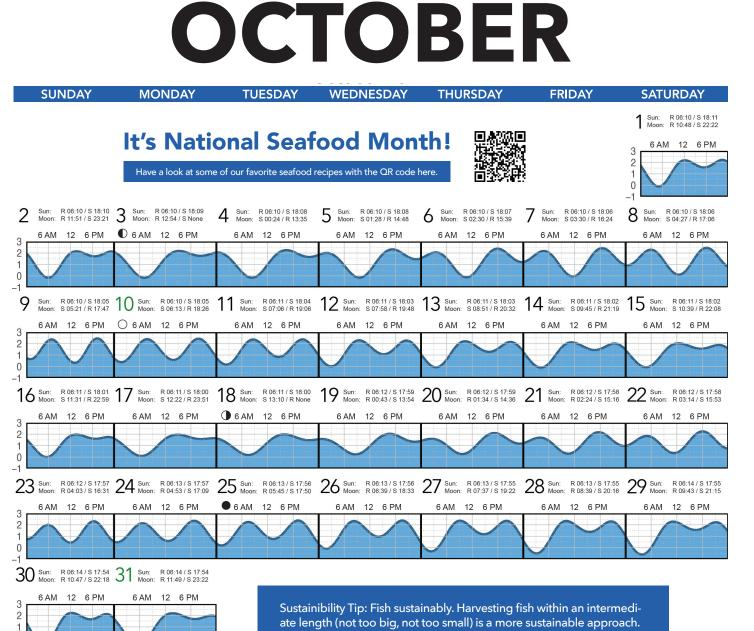
**Dogtooth Tuna** (*Gymnosarda unicolor*) Caught by: Yohei Harada

#### **October Holidays**

10 - Indigenous People's Day 31 - Halloween











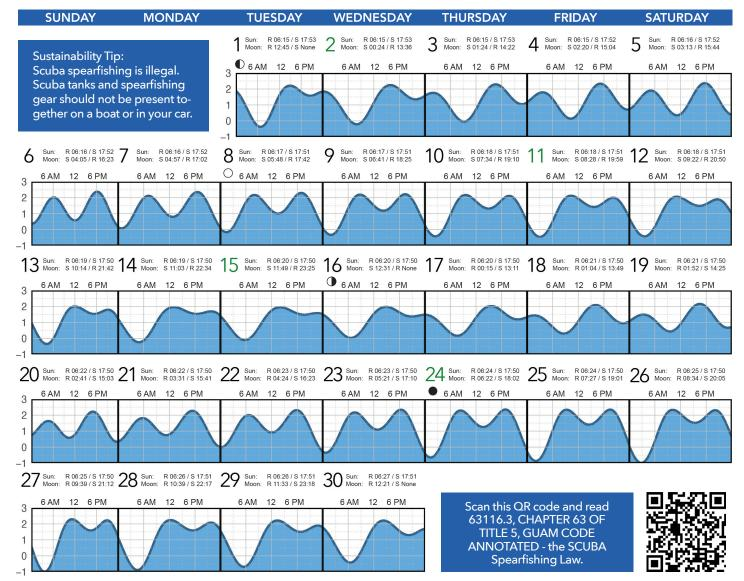
Brown Sweetlips (Plectorhinchus gibbosus) CHamoru: Hamala Caught by: Aaron Collins

#### **November Holidays**

2 - All Souls' Day 11 - Veteran's Day 15 - American Recycles Day 24 - Thanksgiving

#### NOTES





**NOVEMBER** 






**Giant Trevally** (*Caranx ignobilis*) **CHamoru: Mamulan** Caught by: Jason Paulino

#### **December Holidays**

8 - Santan Marian Kamalen 25 - Christmas Day

31 - New Year's Eve





# Marine Protected Areas

### Pati Point

Located on Anderson Airforce Base this marine preserve allows for limited fishing. Fishing for seasonal fish is authorised by special permit. The beaches and surrounding reef are home to Green Sea Turtles.

### Haputo

Haputo Beach is an ecological reserve, this is an unauthorized fishing area.

### **Tumon Bay**

This marine preserve stretches from the cliffs of Ypao to Two Lovers Point. A rich reef full of turtles and Manta rays can be found past the surf line.

## Piti Bay

Piti Bomb Holes Marine preserve allows for limited fishing. Fishing for seasonal fish is authorised by special permit. This location contains a vibrant ecosystem popular for snorkeling and SCUBA diving.

### Sasa Bay

Located in Piti, Sasa Bay contains a mangrove swamp skirting the coastline in a narrow band. There is no fishing, harvesting of any kind allowed in this marine preserve.

## **Orote Point**

Orote Peninsula is an ecological reserve, this is an unauthorized fishing area.







REPORT THREATS TO GUAM'S FISH AND WILDLIFE!

# **Achang Reef Flat**

N

5

W

Located in the village of Malesso' the Achang Reef Flat marine preserve curves around the southern tip of the island. A significant portion of the island's remaining mangrove habitat and sea grass beds are located here.

# **HELP PROTECT OUR ISLAND'S RESOURCES**

# **REPORT ENVIRONMENTAL CRIMES**

## **CALL THE HOTLINE INSTALL THE APP** or 864-TOKA 8 6 5 2 **App Store**



**Google Play** 





# **DO YOUR PART TO PROTECT OUR OCEAN!**



Do not disturb sediment or coral



Do not collect alive or dead marine species



Do not litter




Do not feed, touch, or chase fish



UOG Sea Grant's mission is to integrate and apply research, extension, and education activities to sustain and develop island environments while integrating knowledge and cultural perspectives of island people.

Funding provided by the National Sea Grant College Program, National Oceanic and Atmospheric Administration, under Grant Number NA18OAR4170077. Principal Investigator: Dr. Austin J. Shelton





Marine Laboratory

The Guam Established Programs to Stimulate Competitive Research (Guam EPSCoR) - Guam Ecosystems Collaboratorium's mission is to ensure the sustainability of coral reef ecosystems in the face of environmental change.

This material is based upon work supported by the National Science Foundation under Grant Number OIA-1946352. Principal Investigator: Dr. Terry J. Donaldson



Tide charts prepared by Dr. Tom Schils, UOG Marine Laboratory.